## Montana Bureau of Mines and Geology Open File No. 529

## Geologic Map of the Ennis 30' x 60' Quadrangle, Madison and Gallatin counties, Montana and Park County, Wyoming

K.S. Kellog g and V.S. Williams U.S. Geological Survey, Denver. CO

## 2006

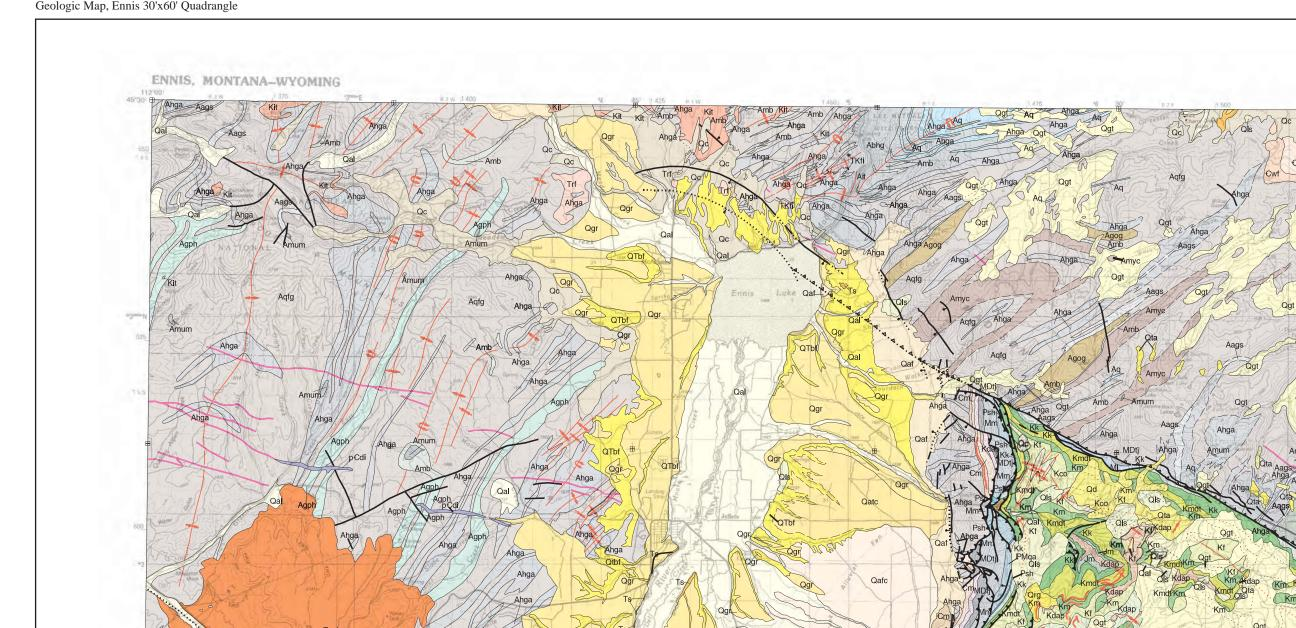
To view a full scale version of this map, **click here**.

For the text files with the map information, click here.

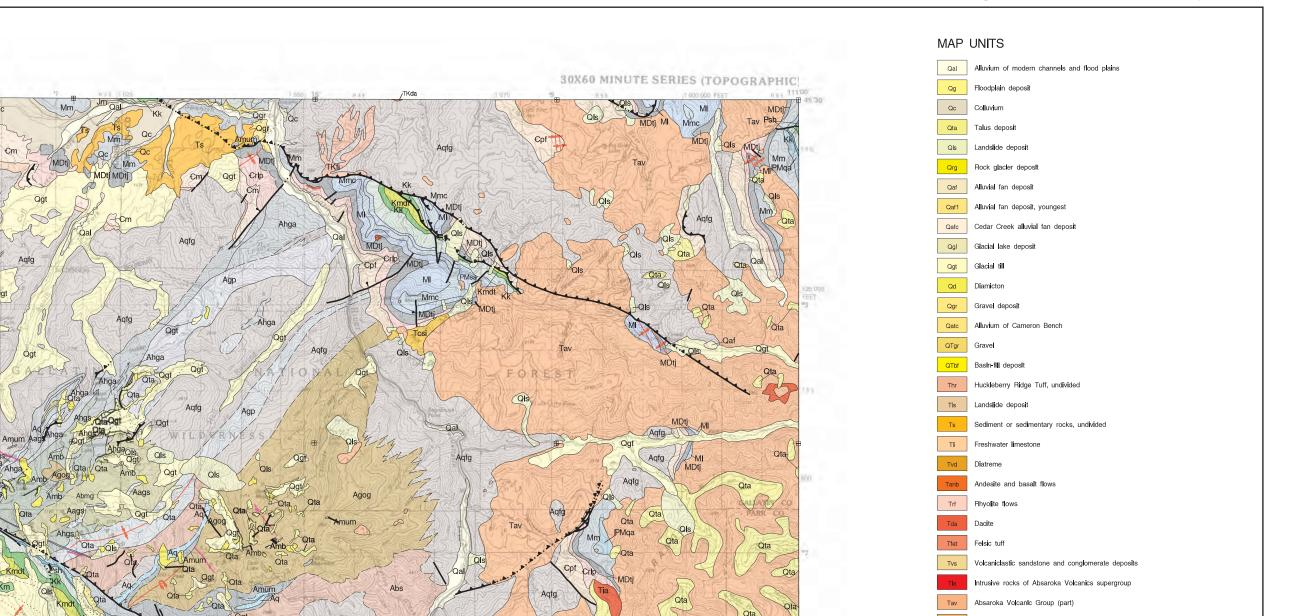
Digital data link

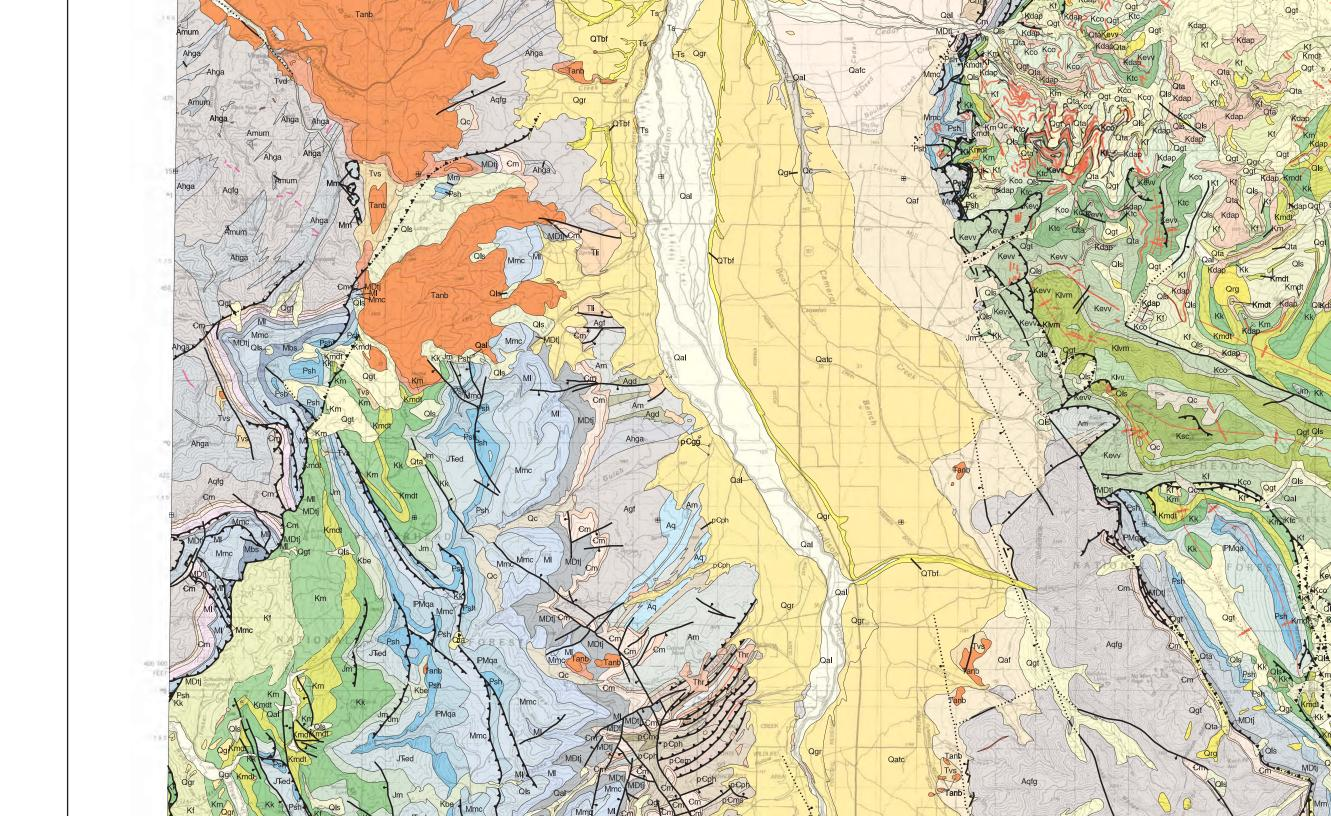
Note— This map was originally published at a scale of 1;100,000 but the page sizes have been modified to fit average printer capabilities ( $8\frac{1}{2} \times 14$ ; legal size paper). There is a an eighth inch overlap on these pages. A full sized colored print of this map can be ordered from the MBMG Publication Sales Office, 1300 West Park Street, Butte, MT, 59701-8997.

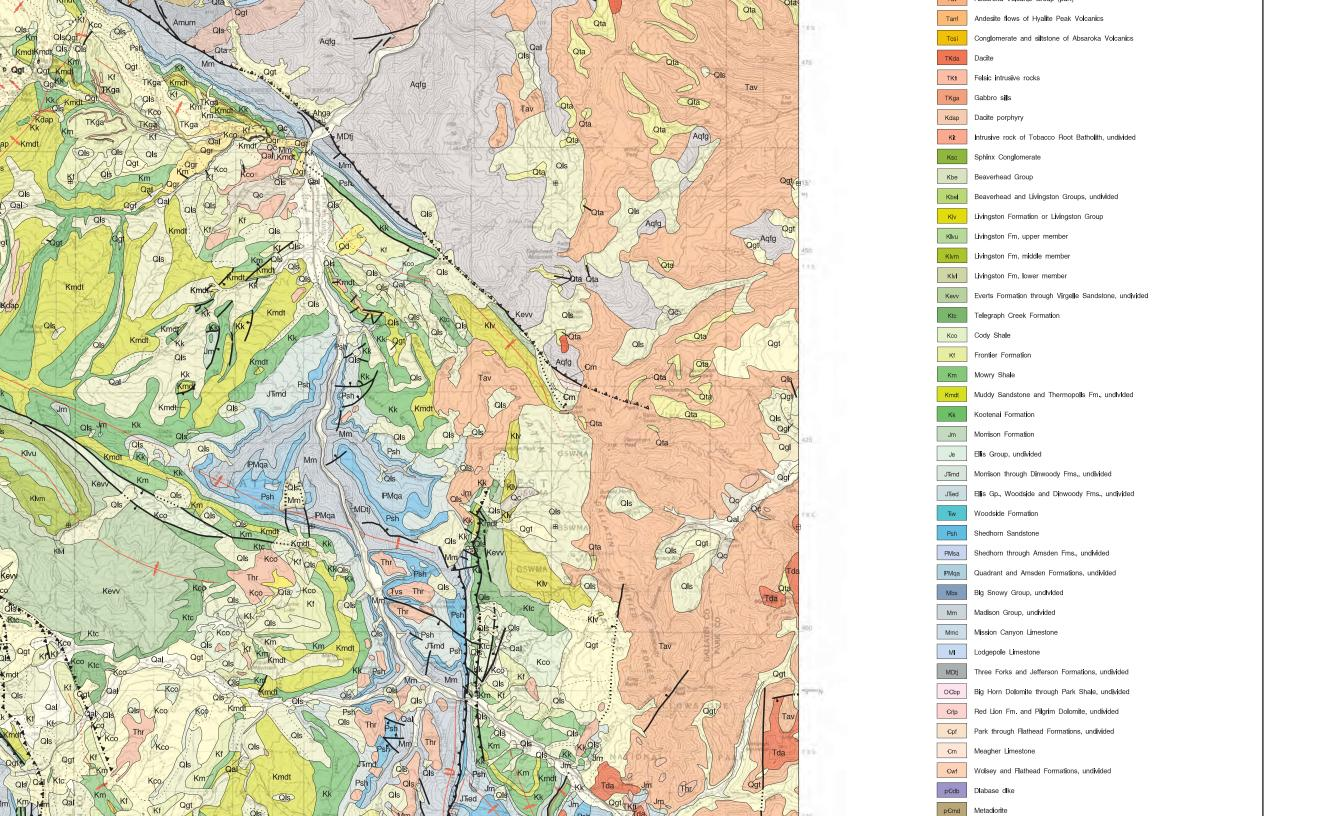
Phone: 406-496-4167 Email: pubsales@mbmg.mtech.edu



## MONTANA BUREAU OF MINES AND GEOLOGY A Department of Montana Tech of The University of Montana







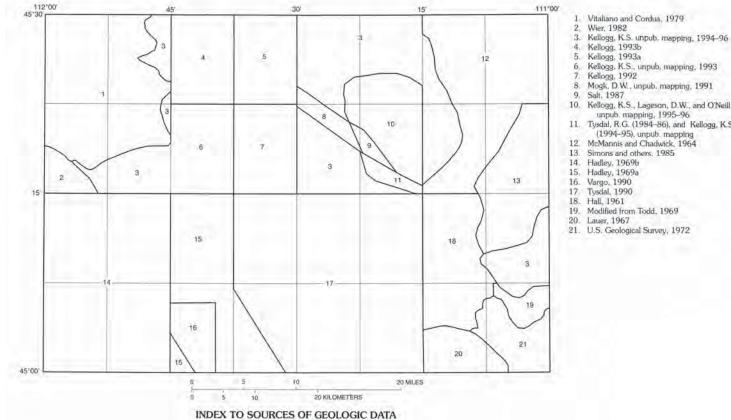


Montana Bureau of Mines and Geology Open File 529

Geologic Map of the Ennis 30' x 60' Quadrangle, Madison and Gallatin Counties, Montana and Park County, Wyoming

Karl S. Kellogg and Van S. Williams, U.S. Geological Survey, Denver, CO

2006



Vitaliano and Cordua, 1979

Kellogg, K.S., unpub, mapping, 1993 Kellogg, 1992 Mogk, D.W., unpub, mapping, 1991

Kellogg, K.S., Lageson, D.W., and O'Neill, J.M., unpub. mapping, 1995–96
 Tysdal, R.G. (1984–86), and Kellogg, K.S.

(1994–95), unpub. mapping McMannis and Chadwick, 1964

Simons and others, 1985
 Hadley, 1969b

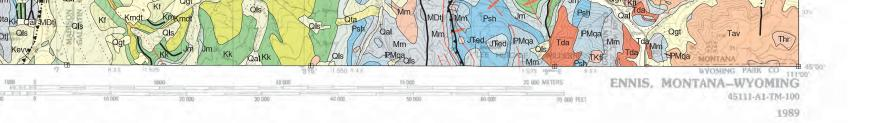
15. Hadley, 1969a 16. Vargo, 1990

17. Tysdal, 1990 18. Hall, 1961 19. Modified from Todd, 1969

20. Lauer, 1967

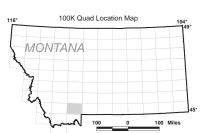
21. U.S. Geological Survey, 1972

GIS production: Ken Sandau and Paul Thale, M





BUTTE SOUTH	BOZEMAN	LIVINGSTON
DILLON	ENNIS	GARDINER
LIMA	HEBGEN LAKE	YELLOW- STONE NAT PARK N



MBMG. Map layout: Susan Smith, MBMG.





Maps may be obtained from
Publications Office
Montana Bureau of Mines and Geology
1300 West Park Street, Butte, Montana 59701-8997
Phone: (406) 496-4167 Fax: (406) 496-4451
http://www.mbmg.mtech.edu

Metadiorite p€ph Epidote-actinolite metasediment Biotite-chlorite schist p€bs p€lf Banded Iron Formation Mylonite schist Blottle gnelss, quartzite, and hornblende gnelss p€gq p€gg Granite gneiss Granite porphyry of Hell Roaring Creek Agp Granite orthognelss Agog Amb Metabasite Hornblende-biotite granodiorite orthogneiss of Summit Lake Meta-ultramafic rocks Quartzofeldspathic gneiss Agph Garnetiferous gneiss of Tobacco Root Mtns. Hornblende-plagioclase gneiss and amphibolite Blottte schlst Gedrite-cummingtonite gneiss Agd Biotite-hornblende gneiss of Beartrap Canyon Amphibolite and hornblende gnelss Aamh Mylonite of Crooked Creek Shear Zone Aluminous gneiss and schist Aags Biotite-muscovite gneiss Aq Quartzite Banded Iron formation Am Marb**l**e